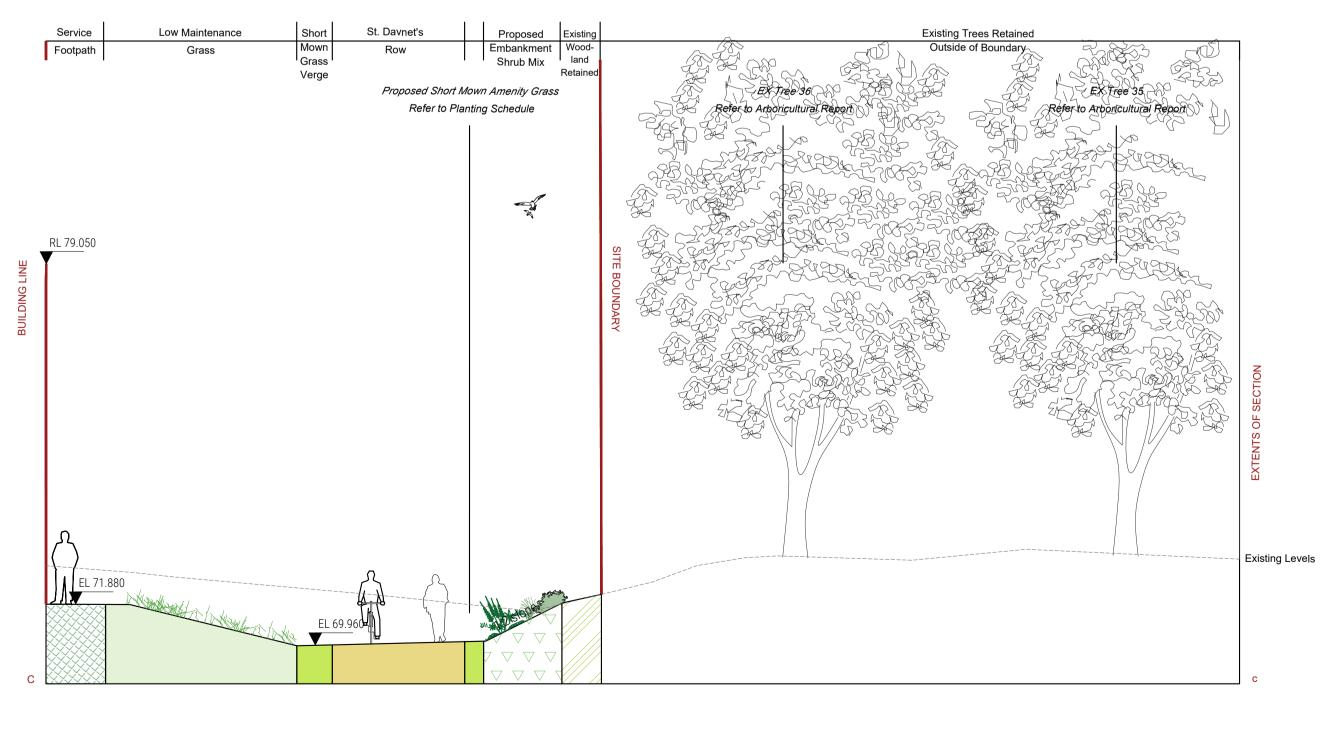
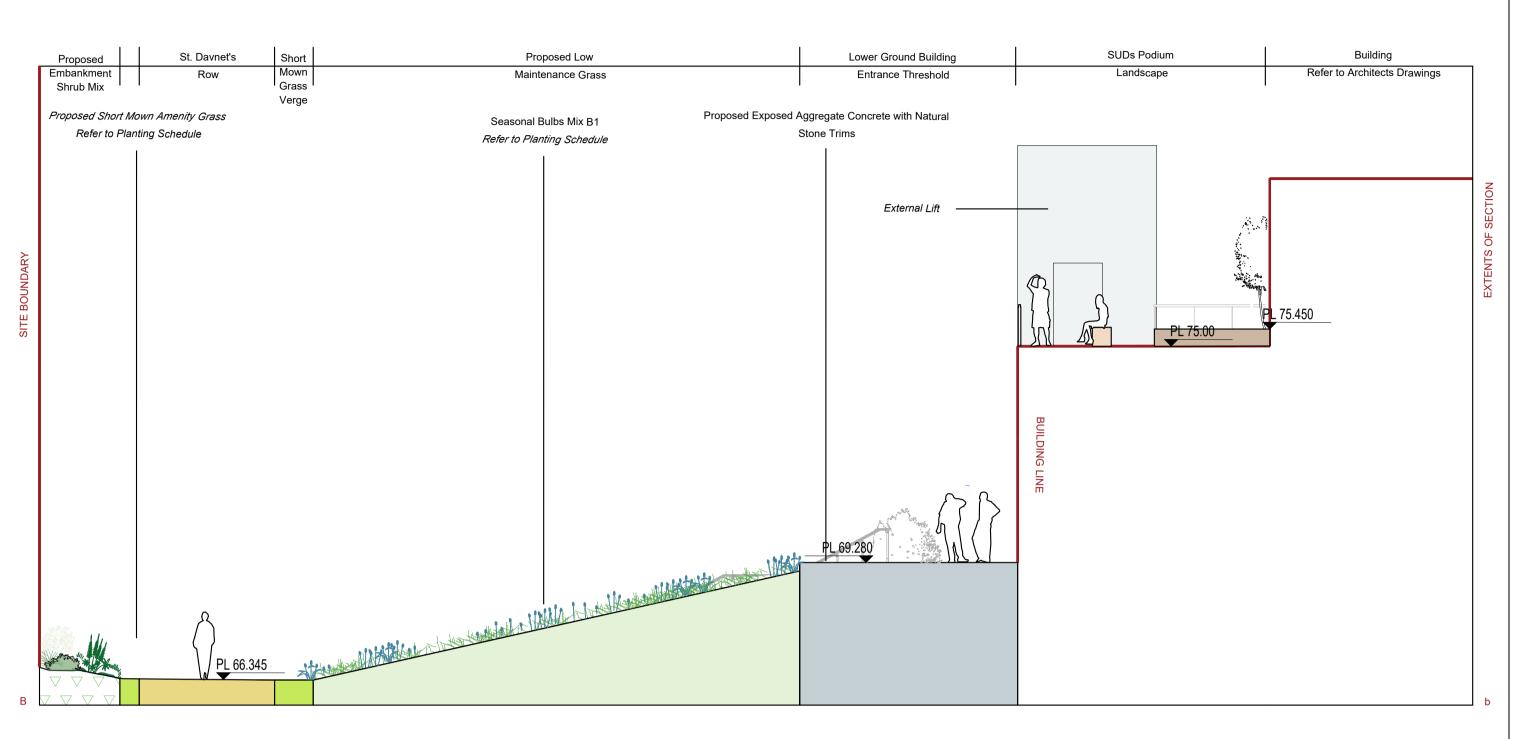


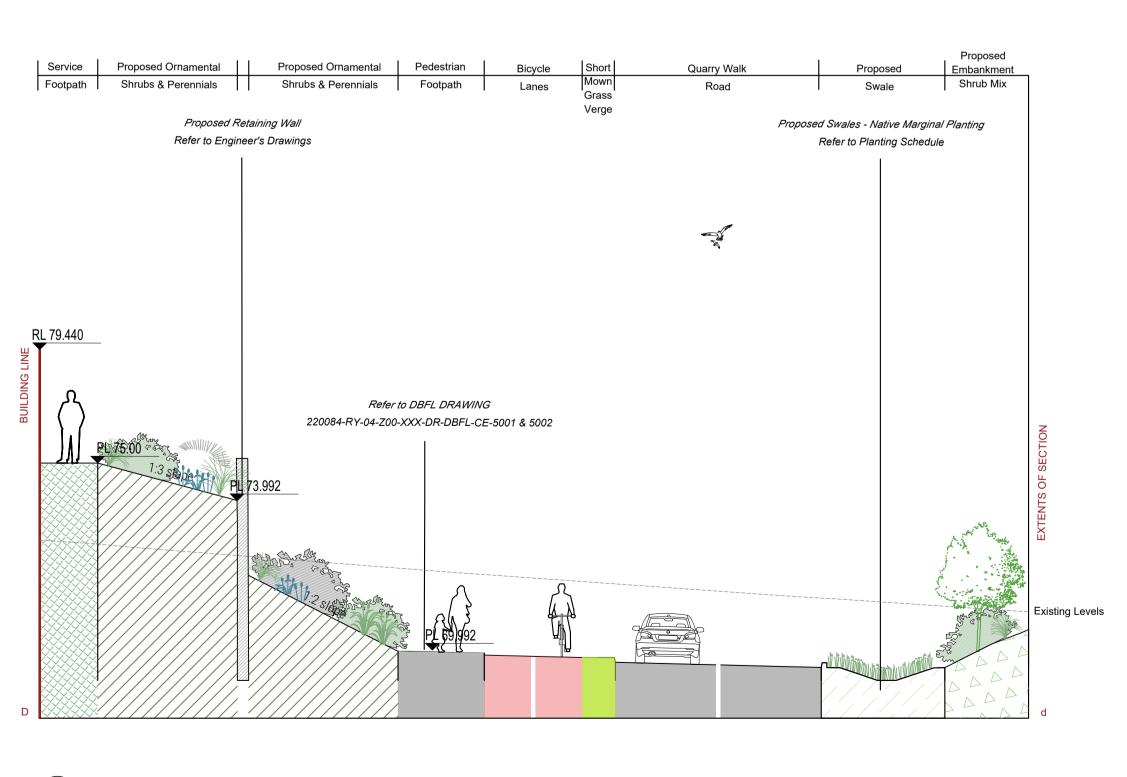
A Indicative Landscape Section A-a SCALE: 1:100@A1



C Indicative Landscape Section C-c SCALE: 1:100 @ A1



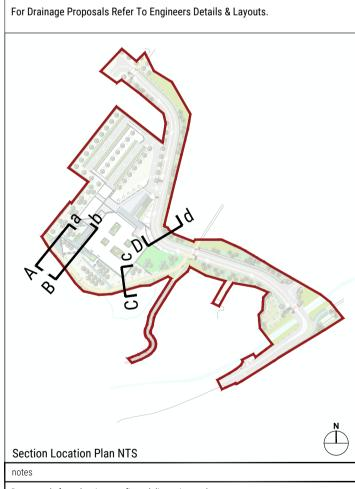
B Indicative Landscape Section B-b SCALE: 1:100 @ A1



D Indicative Landscape Section D-d SCALE: 1:100 @ A1 Note:

All Planting Is Shown Established After 10 Years Growth. For indicative Hard Materials refer to Landscape Architect's Design Statement &

Architect's Details



Do not scale from drawing, use figured dimensions only. All dimensions are to be checked on site by contractor prior to commencement of all work. Discrepancies should be reported immediately. This drawing is to be read in conjunction with all other TPHC drawings and specification. This drawing is the copyright of the Landscape Architect and must not be reproduced or used without permission. Ordnance information base information shown is reproduced from Ordnance Survey material © Crown copyright 2018 Licence Number 100034836.

revision	description	date	autho r
P03	Issued For Planning	23/11/2023	SM

the**paulhogarth**company

LANDSCAPE ARCHITECTURE / URBAN DESIGN / PLANNING											
e: edinburgh@paulhogarth.com e: belfast@paulhogarth.com e: dublin@paulhogarth.com t: +44 (0)131 331 4811 t: +44 (0)28 9073 6690 t: +353 (0)1 897 0272											
visit us at www.paulhogarth.com / find us on: facebook / twitter / instagram / linkedin											
created	15/0	8/2023	drawn	EF	checked	AMG	scale @ A1	1:100			
project number 1524		drawing number		701		revision	P03				
client	Monaghan County Council										
project	Civic Offices										
drawing	Landscape Sections 01 of 03										
status	PLANNING										